



eneral Notes
Hard copies, dwf and pdf will form a controlled issue of the drawing.
All other formats (dwg etc.) are deemed to be an uncontrolled issue
and any work carried out based on these files is at the recipients
own risk. RPS will not accept any responsibility for any errors from
the use of these files, either by human error by the recipient, listing
of the un-dimensioned measurements, compatibility with the
recipients software, and any errors arising when these files are
used to aid the recipients drawing production, or setting out on site.

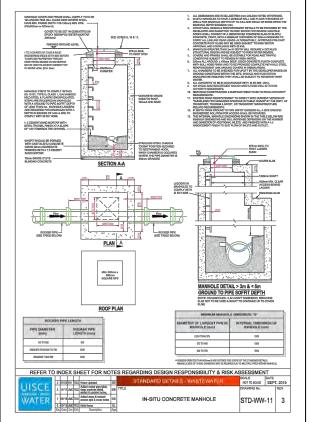
) DO NOT SCALE, use figured dimensions only.

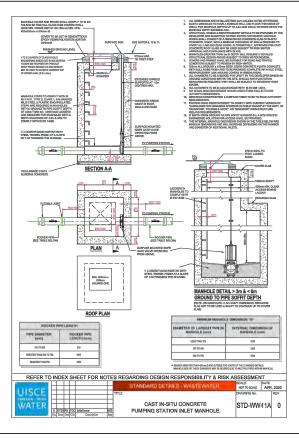
(iii) This drawing is the property of RPS, it is a project confidential classified document. It must not be copied user or its contents divulged without prior written consent. The needs and expectations of client and RPS must be considered when working with this drawing.

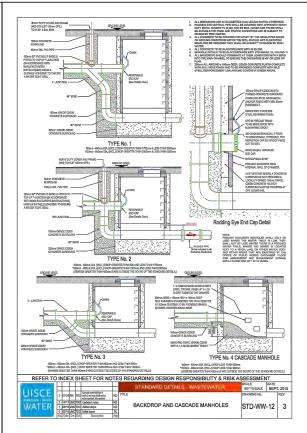
(iv) Information including topographical survey, geotechnical investigation and utility detail used in the design have been provided by others.

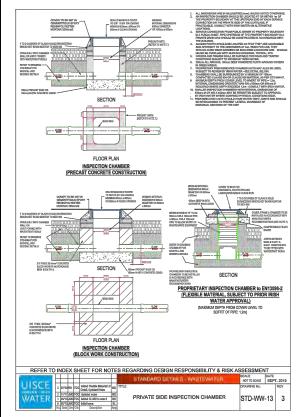
 (v) All Levels refer to Ordnance Survey Datum, Malin Head.

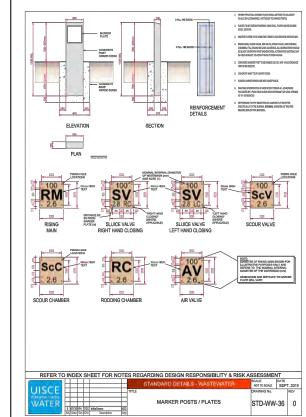
Ordnance Survey Ireland Licence No. CYAL50173842 © Ordnance Survey Ireland/Government of Ireland











bar

General Notes
(i) Hard copies, dwf and pdf will form a controlled issue of the drawing.
All other formats (dwg etc.) are deemed to be an uncontrolled issue
and any work carried out based on these files is at the recipients
own risk. RPS will not accept any responsibility for any errors from
the use of these files, either by human error by the recipient, listing
of the un-dimensioned measurements, compatibility with the
recipients software, and any errors arising when these files are
used to aid the recipients drawing production, or setting out on site.

) DO NOT SCALE, use figured dimensions only.

(iii) This drawing is the property of RPS, it is a project confidential classified document. It must not be copied used or its contents divulged without prior written consent. The needs and expectations of client and RPS must be considered when working with this drawing.

(iv) Information including topographical survey, geotechnical investigation and utility detail used in the design have been provided by others.

 (v) All Levels refer to Ordnance Survey Datum, Malin Head.

S3 P01 2305/22 C Pre-Application Submission

Rev Date S Amendment / Issue App Mo

| Scale | Scale | See Drg. @ A1 | Project | See Drg. @ A3 | | See Drg. @ A3 | | Created on | 21/10/2021 | Sheets | O2 of 02 | | Sheets | O2 of

Ordnance Survey Ireland Licence No. CYAL50173842 © Ordnance Survey Ireland/Government of Ireland